



The next phase of the BusConnects roll out continues

New routes launching on the 26th of January

- E1** Northwood - DCU - City Centre - Bray - Ballywaltrim ⁽²⁴⁾
- E2** Harristown - DCU - City Centre - Dún Laoghaire ⁽²⁴⁾
- 19** Dublin Airport - DCU - City Centre (Parnell Square/Merrion Square)
- L1** Newtownmountkennedy - Greystones Station - Bray Station
- L2** Newcastle - Greystones Station - Bray Station
- L3** North Delgany - Greystones Station - Glenbrook Park
- L12** Ballywaltrim - Herbert Road - Bray Station
- L14** Southern Cross Road - Bray Station - Palermo
- L15** Enniskerry Golf Club - Bray Station
- L26** Kiltarnan - Cornelscourt - Blackrock Station
- L27** Leopardstown Valley - Cornelscourt - Dún Laoghaire
- X1** Kilcoole - Greystones - City Centre (Hawkins Street)
- X2** Newcastle - Kilcoole - Greystones - Brides Glen - City Centre (Hawkins Street)

The BusConnects Network Redesign


BusConnects is the National Transport Authority's (NTA) programme to greatly improve bus services in Irish cities. The aim of the network is to improve the existing Transport for Ireland (TFI) system through enhanced bus services with high frequency Spines and new Local, Orbital and Radial routes. Following the recent commencement of Orbital route N2 (Heuston Station to Clontarf Road Station), the Phase 6a roll out continues on the **26th January**.

Areas served by Phase 6a include:

- Santry
- Ballymun
- DCU (Santry)
- Dublin Airport
- Clontarf
- Phibsborough
- Broombridge
- City Centre
- Heuston Station
- Stillorgan
- UCD (Belfield)
- Bray
- Dún Laoghaire
- Greystones
- Newcastle

Benefits of the BusConnects programme include:

- Increased capacity and frequency.
- Enhanced all day, night-time and weekend services.
- Improved ticketing system to allow for free interchange between applicable TFI services with the TFI 90 Minute Fare.



Phase 6a continues to roll out on the 26th of January

This phase introduces new 24 hour Spines **E1** and **E2**. It will also include the launch of **Radial Route 19**, Local routes **L1, L2, L3, L12, L14, L15, L26, L27** and Peak routes **X1** and **X2**.

Radial route 19 will initially operate to and from Parnell Square and to and from Merrion Square at peak times. An all-day service to and from Merrion Square will commence in April.

The following routes will no longer operate: **46a, 46e, 63, 63a, 84, 84a, 84x, 143, 144, 145, 155, 184** and **185**.

The following existing routes operated by Dublin Bus will be diverted:

- **Route 4** from Monkstown will be diverted at O'Connell Bridge to Heuston Station.
- **Route 11** from Sandyford will be diverted at Parnell Square to run via Phibsborough and the North Circular Road to the Phoenix Park.
- **Route 13** from Grange Castle will terminate at Mountjoy Square.

Fares

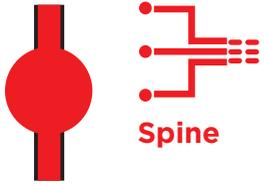
The **TFI 90 Minute Fare** applies to most journeys in the Dublin area, along with some parts of East Kildare and North Wicklow. It allows you to transfer between Dublin City Bus (Dublin Bus and Go-Ahead Ireland Dublin city services), Luas, DART and commuter rail (zones 1 to 4 in the Short Hop Zone) for free during 90 minutes when using a TFI Leap Card. You must touch-on every time you board a service to demonstrate you hold a valid ticket for each journey. As long as you touch-on your last service within 90 minutes of the first touch-on, you will qualify for the TFI 90 Minute Fare.



TFI Leap Fares	Adult	Young Adult (19-25) / Student	Child
Short Fare	€1.50	€0.75	€0.65
TFI 90 Minute Fare	€2.00	€1.00	€0.65

New network route types

The BusConnects Network Redesign has introduced five types of route which operate in different ways.



Spine

Spines are very frequent routes made up of individual bus services that are timetabled to work together over their common sections. Some examples of **Spines** already rolled out include the **C1, C2, C3, C4, G1, G2, H1, H2** and **H3**.



Radial

Radials are other services that operate into Dublin city centre. These services are not part of any **Spine** and operate to their own timetable. Some examples of **Radials** already rolled out include the **52, 60** and **74**.



Orbital

Orbitals provide connections between suburbs, without having to travel into the city centre. Some examples of **Orbitals** already rolled out include the **N4, N6, S2, S4, S6, S8, W2, W4** and **W6**.



Peak Only/Express

Peak routes operate during peak travel periods, providing additional capacity along key bus corridors. Express routes are direct services from outer suburbs to the city centre during peak hours, serving limited stops to get passengers to their destination faster. Some examples Peak/Express already rolled out include the **X25, X26, X27, X28, X30, X31, X32**.

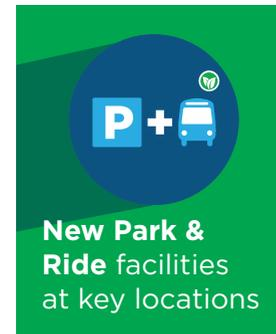



Local

Locals provide connections to local centres and link to onward transport connections. Some examples of **Locals** already rolled out include the **L25, L51, L52, L53, L54, L55, L58, L59**.

Benefits of the BusConnects programme

It provides additional capacity and increased frequency, especially at evenings and weekends. More 24-hour services have been introduced to assist shift workers and support the night-time economy.



Frequency Guide: E1, E2, 19, L1, L2, L3, L12, L14, L15, L26 and L27

Weekday		AM										PM										AM							
Route No.		5	6	7	8	9	10	11	12	1	2	3	4	5	6	7	8	9	10	11	12	1	2	3	4				
The number in each box below is the expected time in minutes between buses																													
E1	Northwood - DCU - City Centre - Bray - Ballywaltrim ⁽²⁴⁾	60	10	8	8	10	10	10	10	10	10	10	8	8	8	10	10	10	10	20	approx. every 1h								
E2	Harristown - DCU - City Centre - Dún Laoghaire ⁽²⁴⁾	60	10	8	8	10	10	10	10	10	10	10	8	8	8	10	10	10	10	20	approx. every 1h								
19*	Dublin Airport - DCU - City Centre (Parnell Square/Merrion Square)	20	20	20	20	20	20	20	20	20	20	20	20	20	20	20	20	20	20	20	-	-	-	60	30				
L1	Newtownmountkennedy - Greystones Station - St. Andrew's National School - Bray Station	-																		approx. every 30mins					-	-	-	-	-
L2	Newcastle - Greystones Station - Bray Station	60																		approx. every 30mins					-	-	-	-	-
L3	North Delgany - Greystones Station - Glenbrook Park	-																		approx. every 30mins					60	-	-	-	-
L12	Ballywaltrim - Herbert Road - Bray Station	-	20	20	20	20	20	20	20	20	20	20	20	20	20	30	30	30	30	30	-	-	-	-	-				
L14	Southern Cross Road - Bray Station - Palermo	-																		approx. every 30mins					60	-	-	-	-
L15	Enniskerry Golf Club - Bray Station	-																		approx. every 1hour					-	-	-	-	-
L26	Kilternan - Cornelscourt - Blackrock Station	-																		approx. every 30mins					60	-	-	-	-
L27	Leopardstown Valley - Cornelscourt - Dún Laoghaire	-																		approx. every 30mins					60	-	-	-	-

Saturday		AM										PM										AM							
Route No.		5	6	7	8	9	10	11	12	1	2	3	4	5	6	7	8	9	10	11	12	1	2	3	4				
The number in each box below is the expected time in minutes between buses																													
E1	Northwood - DCU - City Centre - Bray - Ballywaltrim ⁽²⁴⁾	60	15	15	15	10	10	10	10	10	10	10	10	10	15	15	15	15	20	approx. every 1h									
E2	Harristown - DCU - City Centre - Dún Laoghaire ⁽²⁴⁾	60	15	15	15	10	10	10	10	10	10	10	10	10	15	15	15	15	20	approx. every 1h									
19*	Dublin Airport - DCU - Parnell Square	30	20	20	20	20	20	20	20	20	20	20	20	20	20	20	20	20	20	20	-	-	-	60	30				
L1	Newtownmountkennedy - Greystones Station - St. Andrew's National School - Bray Station	-																		approx. every 30mins					-	-	-	-	-
L2	Newcastle - Greystones Station - Bray Station	-																		approx. every 30mins					-	-	-	-	-
L3	North Delgany - Greystones Station - Glenbrook Park	-	60	60															approx. every 30mins					60	-	-	-	-	
L12	Ballywaltrim - Herbert Road - Bray Station	-	-	30	30	20	20	20	20	20	20	20	20	20	30	30	30	30	30	-	-	-	-	-					
L14	Southern Cross Road - Bray Station - Palermo	-	-	60	60															approx. every 30mins					60	-	-	-	-
L15	Enniskerry Golf Club - Bray Station	-																		approx. every 1hour					-	-	-	-	-
L26	Kilternan - Cornelscourt - Blackrock Station	-	60	60	60	30	30	30	30	30	30	30	30	30	30	30	30	30	30	60	-	-	-	-	-				
L27	Leopardstown Valley - Cornelscourt - Dún Laoghaire	-	60	60	60															approx. every 30mins					60	-	-	-	-

Sunday & Public Holidays		AM										PM										AM								
Route No.		5	6	7	8	9	10	11	12	1	2	3	4	5	6	7	8	9	10	11	12	1	2	3	4					
The number in each box below is the expected time in minutes between buses																														
E1	Northwood - DCU - City Centre - Bray - Ballywaltrim ⁽²⁴⁾	60	60	20	20	20	10	10	10	10	10	10	10	10	20	20	20	20	20	approx. every 1h										
E2	Harristown - DCU - City Centre - Dún Laoghaire ⁽²⁴⁾	60	60	20	20	20	10	10	10	10	10	10	10	10	20	20	20	20	20	approx. every 1h										
19*	Dublin Airport - DCU - Parnell Square	30	30	20	20	20	20	20	20	20	20	20	20	20	20	20	20	20	20	20	-	-	-	60	30					
L1	Newtownmountkennedy - Greystones Station - St. Andrew's National School - Bray Station	-																		approx. every 30mins					-	-	-	-	-	
L2	Newcastle - Greystones Station - Bray Station	-																		approx. every 30mins					-	-	-	-	-	
L3	North Delgany - Greystones Station - Glenbrook Park	-	-	60	60															approx. every 30mins					60	-	-	-	-	
L12	Ballywaltrim - Herbert Road - Bray Station	-	-	-	60	60															approx. every 30mins					-	-	-	-	-
L14	Southern Cross Road - Bray Station - Palermo	-	-	-	60	60															approx. every 30mins					60	-	-	-	-
L15	Enniskerry Golf Club - Bray Station	-																		approx. every 1hour					-	-	-	-	-	
L26	Kilternan - Cornelscourt - Blackrock Station	-	-	60	60	60															approx. every 30mins					60	-	-	-	-
L27	Leopardstown Valley - Cornelscourt - Dún Laoghaire	-	-	60	60	60															approx. every 30mins					60	-	-	-	-

*Radial route 19 will initially operate to and from Parnell Square and to and from Merrion Square at peak times. An all-day service to and from Merrion Square will commence in April.

See transportforireland.ie for timetable information including Express routes (X1, X2)

The table above provides an approximate guide to frequencies.

Interchange between TFI services

Phase 6a offers brand new connections across multiple modes of transport. Just use your TFI Leap Card as normal to interchange with the below services.

Route No.	Interchange with other TFI bus, train and tram services*	
E1 E2	 Switch at Ballywaltrim with E1 to connect with routes X1, X2 and L12	
	  Switch at Dún Laoghaire with E2 to connect with DART Station and route S8	
	 Switch at Bray Road to connect with routes L26 and L27	
	 Switch at Leopardstown Road to connect with route S8	
	 Switch at Mount Merrion Avenue to connect with route S6	
	 Switch at Waterloo Road to connect with route S2	
	 Switch at Home Farm Road to connect with route 19	
	  Switch at O'Connell Street for access to Luas Green and Red Line	
	 Switch at Griffith Avenue to connect with route N2	
	 Switch at Glasnevin Avenue to connect with route N4	
	 Switch at Balbutcher Lane with E2 to connect with route N6	
	19	 Switch at Parnell Square for access to Luas Green Line
		 Switch at St. Mobhi Road to connect with routes E1 and E2
 Switch at Griffith Avenue to connect with route N2		
 Switch at Glasnevin Avenue to connect with route N4		
 Switch at Dublin Airport for numerous connections including: 702, 700, 701, 704x, 717, 750, 726, 736, 750		
X2	 Switch at Cherrywood and or Brides Glen for access to Luas Green Line	

Route No.	Interchange with other TFI bus, train and tram services*
L1 L2 L3	 L1 switch at Mill Road to connect with routes L3, X1 and X2
	  L1 and L2 switch at Bray Main Street to connect with E1
	 Connect with routes X1 and X2 at Kilcoole
	 L2 switch at Greystones to connect with routes L3, X1 and X2
L12 L14 L15	 L12 switch at Bray to connect with routes L1, L2, L14, L15 and E1
	 L14 switch at Bray to connect with routes L1, L2, L12, L15 and E1
	 L15 switch at Bray to connect with routes L1, L2, L12, L14 and E1
L26 L27	  L26 switch at Carrickmines to connect with Luas Green Line and route L27
	 L26 switch at Bray Road to connect with route E1
	 L26 switch at Blackrock to connect with route S6

 Luas Red Line  Luas Green Line  DART  TFI Bus Routes

*The above table is a guide to key Phase 6a interchange options, use the TFI Live app when planning your trip.

Get the apps:

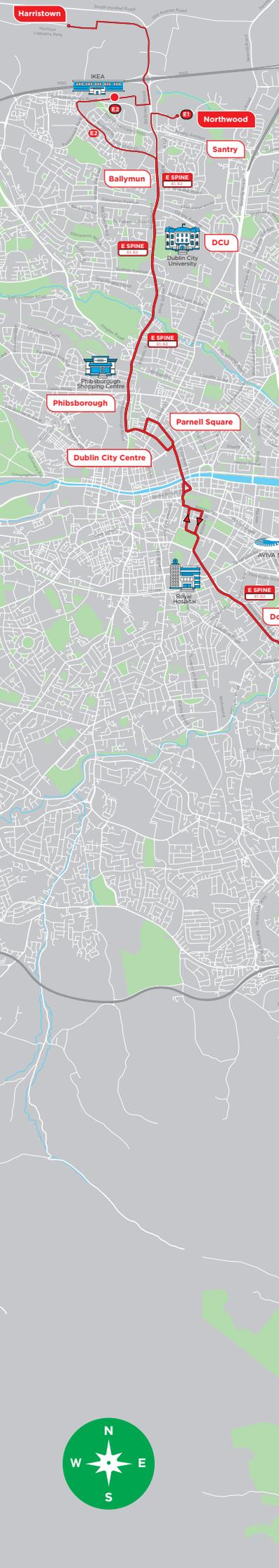


TFI
Live



Leap
Top-Up



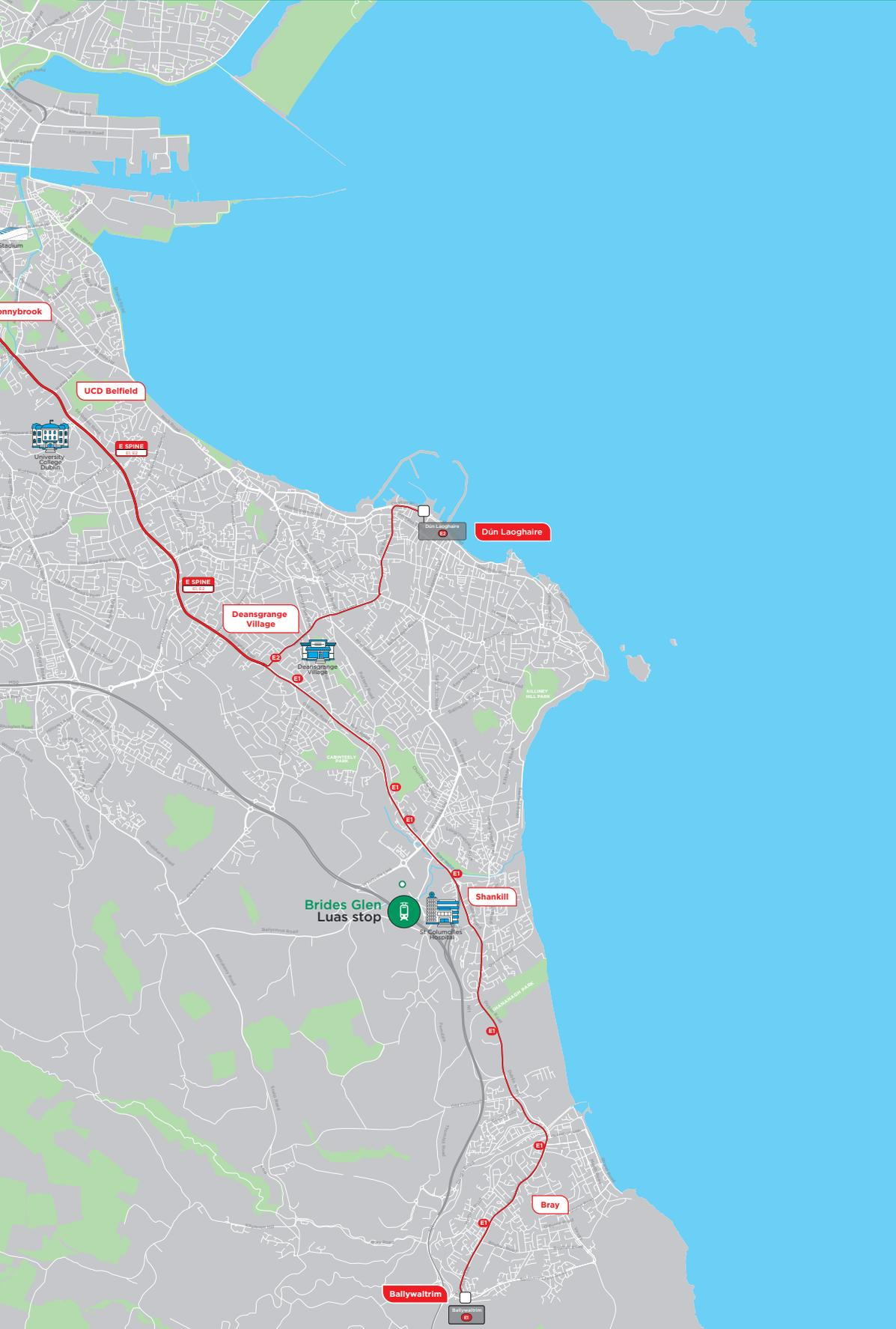


E1: An Choill Thuaidh - OCBÁC - Lár na Cathrach - Bré -
Baile Bhalraim

E2: Baile Anraí - OCBÁC - Lár na Cathrach -
Dún Laoghaire

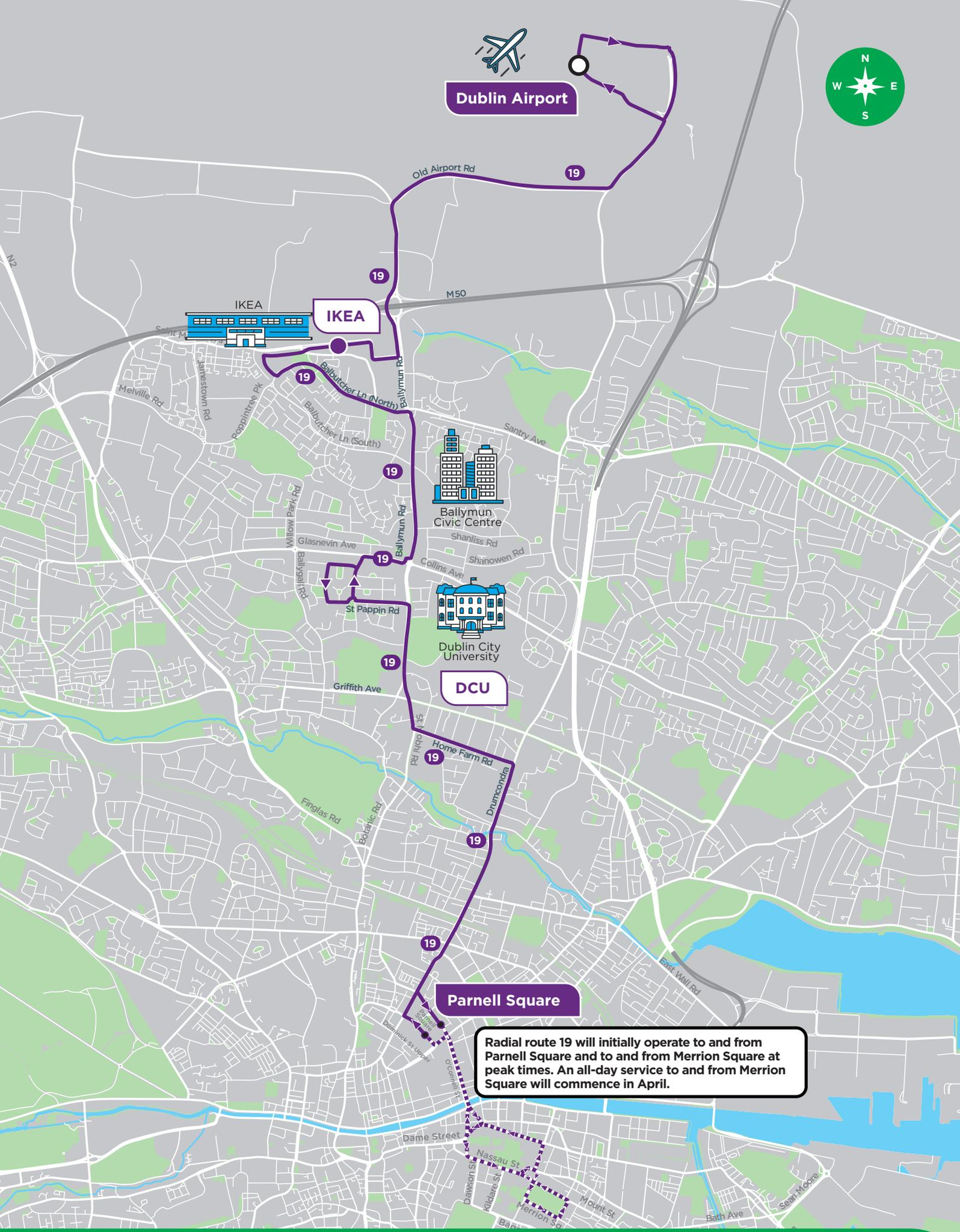
E1: Northwood - DCU - City Centre - Bray - Ballywaltrim

E2: Harristown - DCU - City Centre - Dún Laoghaire



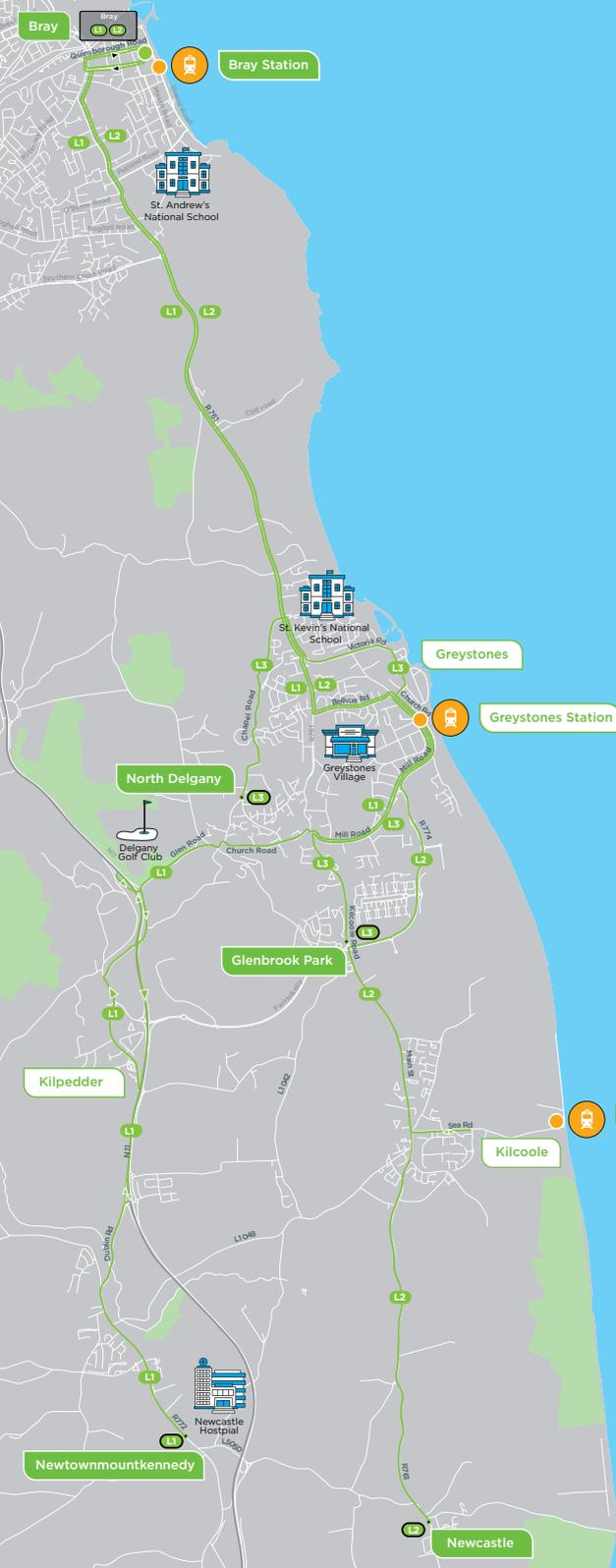


Dublin Airport



Radial route 19 will initially operate to and from Parnell Square and to and from Merrion Square at peak times. An all-day service to and from Merrion Square will commence in April.

19: Aerfort Bhaile Átha Cliath - OCBÁC- Cearnóg Parnell
19: Dublin Airport - DCU - Parnell Square



L1: Baile an Chinnéidigh –
Stáisiún na gCloch Liath –
Stáisiún Bhré

L2: An Caisleán Nua –
Stáisiún na gCloch Liath –
Stáisiún Bhré

L3: Deilgne Thuaidh –
Stáisiún na gCloch Liath –
Páirc Ghleann an tSruháin

L1: Newtownmountkenne-
dy – Greystones Station –
Bray Station

L2: Newcastle –
Greystones Station –
Bray Station

L3: North Delgany –
Greystones Station –
Glenbrook Park





Enniskerry Golf Club

L15



Enniskerry

L15

L12: Baile Bhaltraim - Bóthar Herbert - Stáisiún Bhré
L14: Southern Cross Road - Stáisiún Bhré - Palermo
L15: Club Gailf Inis Ciarraí - Stáisiún Bhré



L12: Ballywaltrim - Herbert Road - Bray Station

L14: Southern Cross Road - Bray Station - Palermo

L15: Southern Cross Road - Bray Station - Palermo



- L26:** Cill Tiarnáin - Cúirt Choirnéil - Stáisiún na Carráige Duibhe
- L27:** Gleann Ard Bhaile na Lobhar - Cúirt Choirnéil - Dún Laoghaire
- L26:** Kiltarnan - Cornelscourt - Blackrock Station
- L27:** Leopardstown Valley - Cornelscourt - Dún Laoghaire

For more information call 0818 294 015 or fill out the contact form on transportforireland.ie

The Travel Assistance Scheme is run by Dublin Bus on behalf of Transport for Ireland within the Greater Dublin Area. Its aim is to help customers use public transport on their own, especially those with disabilities and reduced mobility.

The scheme is open to all over the age of eighteen, and available on Dublin City buses (operated by Dublin Bus and Go-Ahead Ireland), Luas and DART services in the Greater Dublin Area. For further information on how to use the scheme call **0818 294 015**.



**We're Transport for Ireland,
we're transport for you**